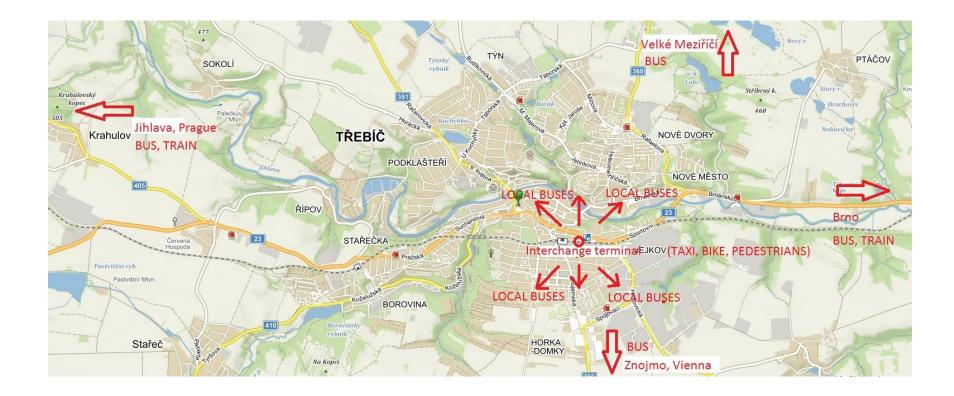




Transport relationships near Trebic



Individual transport system

- only one main road with east-west with various radial roads (photo above)
- continual growthing amount of car
- progresive rate on public carparks (parking policy)
- residental parking zones







Main railway station in Trebic with multimodal transport terminal

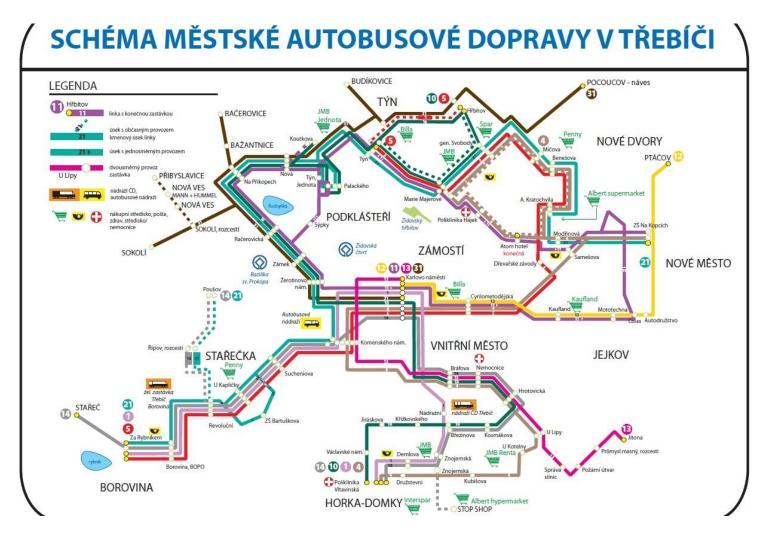
Opened 1.5. 2015





:

Maps of public transport system (10 lines)



Public transport system

- One way ticket 12,- Kč (0,5 Euro)
- Operating daily from 4:30 23:00
- Central junction on main square
- 910 000 km per year
- Municipality compensation 6,- Kč (0,25 Euro) to each ticket (1,5 million Euros)



Mercedes-Benz Conecto near main railway station

............

Our new projects



Bike line, Modřínová street


••••••• www.trebic.cz

Our new projects



Bike trail no. 26, Bike underpass

Our new projects



Bike box on terminal

Our new projects





Spinwire parking system

Our vision

- SUMP (2019 2020).
- Public e-bike sharing system (2020).
- Smart "Spin wire" detect system on 3 biggest parks (2019).
- To built main road by-pass (2025).
- To established electric train system between Brno and Trebic.
- Sustainable transport education for secondary schools.



Thanks for your attention

Aleš Kratina E-mail: a.kratina@trebic.cz Cell phone:+420725948844